

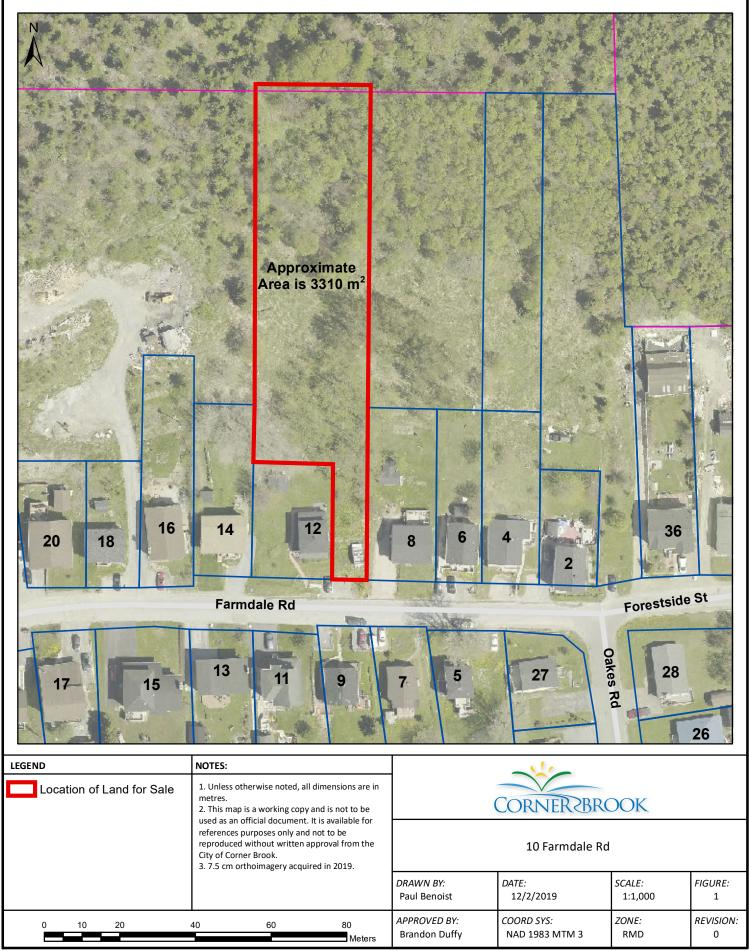
	3. 7.5 cm orthoimagery acquired in 2019.				
	 Size and shape of parcel is approximate as no survey is available. 	DRAWN BY: Paul Benoist	DATE: 12/2/2019	<i>SCALE:</i> 1:1,000	FIGURE: 1
0 10 20 4	10 60 80	APPROVED BY: Brandon Duffy	COORD SYS: NAD 1983 MTM 3	<i>ZONE:</i> RMD	REVISION: 0

2. This map is a working copy and is not to be used as an official document. It is available for references purposes only and not to be reproduced without written approval from the

City of Corner Brook.

045-282 - Farmdale Road





045-288 - 10 Farmdale Road



DESCRIPTION OF LAND FOR AGNES GOUGH AND RHODA GILBERT 10 Farmdale Road, Corner Brook

All that piece or parcel of land lying north of Farmdale Road, in the City of Corner Brook, in the Province of Newfoundland and Labrador, being further bounded and described as follows:

Beginning at a point on the northerly limit of Farmdale Road, the said point being the southeast angle of the herein described parcel of land, the said angle having co-ordinates of North 5,423,157.003 and East 343,423.039;

Running Thence from the above described point of beginning by land of Lance Ereaut and by land of Dorman Reid or Assigns, north zero degrees two minutes forty-eight seconds west (N 0° 02' 48" W) one hundred twenty-nine decimal zero eight three (129.083) metres;

Thence Running by the southerly limit of a Road Reserve, 6.1 metres wide, south eighty-nine degrees fifty-seven minutes thirteen seconds west (S 89° 57' 13" W) thirty decimal four seven five (30.475) metres;

Thence Running by land of John T. Finn or Assigns, and by land of Brian Duffey, south zero degrees two minutes forty-eight seconds east (S 0° 02' 48" E) ninety-eight decimal zero two four (98.024) metres;

Thence Running by land of Melvin Davis, south eighty-eight degrees fifty-seven minutes twentyeight seconds east (S 88° 57' 28" E) twenty-one decimal three three six (21.336) metres;

Thence Running by land of Melvin Davis, south zero degrees two minutes fifty seconds east (S 0° 02' 50" E) thirty decimal four eight zero (30.480) metres;

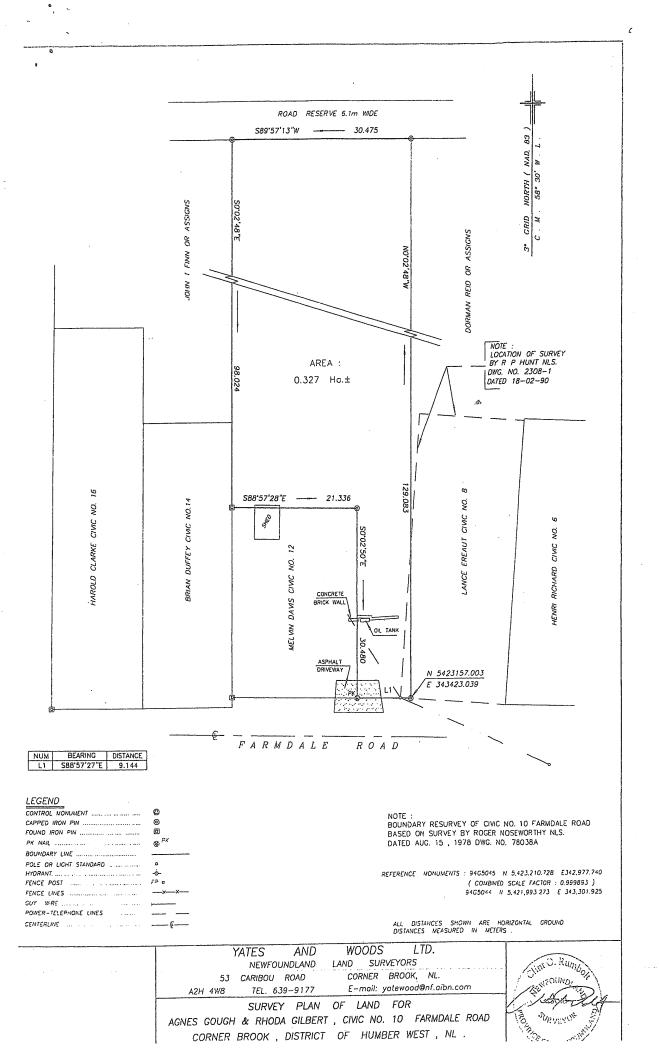
Thence Running by the northerly limit of Farmdale Road, south eighty-eight degrees fifty-seven minutes twenty-seven seconds east (S 88° 57' 27" E) nine decimal one four four (9.144) metres, more or less, to the point of beginning;

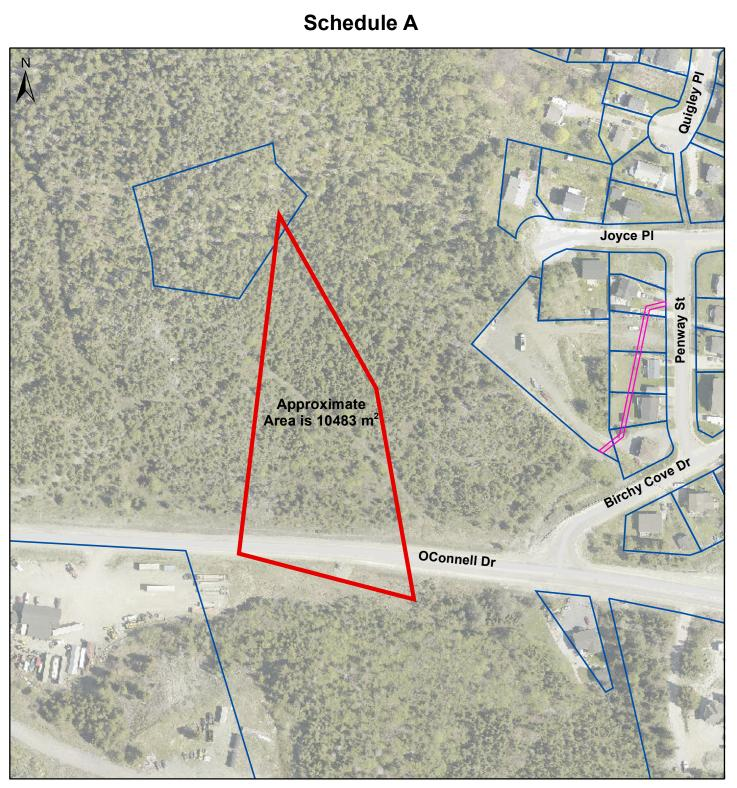
Containing an area of zero decimal three two seven (0.327) of an hectare, more or less, and being more particularly shown on Yates and Woods Limited drawing no. 14139, dated July 7, 2014;

All bearings refer to 3° Grid North (NAD 1983) as referred to the Transverse Mercator Projection for the Province of Newfoundland and Labrador with the Central Meridian at 58° 30' west longitude;

Yates and Woods Limited







LEGEND	NOTES:			
Location of Land for Sale	 Unless otherwise noted, all dimensions are in metres. This map is a working copy and is not to be 	CORN		
	used as an official document. It is available for references purposes only and not to be reproduced without written approval from the City of Corner Brook. 3. 7.5 cm orthoimagery acquired in 2019.	O'Connell Dr		
	 Size and shape of parcel is approximate as no survey is available. 	DRAWN BY: Paul Benoist	DATE: 12/2/2019	
0 20 40	80 120 160 Meters	APPROVED BY: Brandon Duffy	COORD SYS: NAD 1983 M	



Connell Dr (PARID 047855)

NAD 1983 MTM 3

SCALE:

ZONE:

OS/R

1:2,000

FIGURE:

1

REVISION:

0

<u></u>
55)
78
4
Õ
\Box
Ľ
\leq
Ŀ
-
\Box
_
Φ
1
ō
ŭ
õ
2
i
00
47
0
\Box
Ľ
\leq
E.
5
$\overline{\Box}$
_
Ð
5
õ
Ò
Ð
N.
Ū
-
Ъ
Ē
Ō
Q
Ō
0
ő
/iD
Jav
5
-
9
5
Q
ဟ်
0
2
DT .
Φ
eme
gei
0
g
an
_
2
2
σ
La
g\La
ing/La
ning/
Ing/
ning/
anning\
anning\
anning\
anning\
v & Planning\
ev & Planning/
t, Dev & Planning\
ev & Planning/
t, Dev & Planning\
t, Dev & Planning\
d Mgmt, Dev & Planning/
Mgmt, Dev & Planning/
d Mgmt, Dev & Planning/
g, Land Mgmt, Dev & Planning\
ng, Land Mgmt, Dev & Planning\
g, Land Mgmt, Dev & Planning\
ng, Land Mgmt, Dev & Planning\
\Eng, Land Mgmt, Dev & Planning\
/ork\Eng, Land Mgmt, Dev & Planning\
\Eng, Land Mgmt, Dev & Planning\
/ork\Eng, Land Mgmt, Dev & Planning\
/ork\Eng, Land Mgmt, Dev & Planning\
:: W:\Work\Eng, Land Mgmt, Dev & Planning\
/ork\Eng, Land Mgmt, Dev & Planning\
ath: W:\Work\Eng, Land Mgmt, Dev & Planning\
:: W:\Work\Eng, Land Mgmt, Dev & Planning\
nt Path: W:\Work\Eng, Land Mgmt, Dev & Planning\
ent Path: W:\Work\Eng, Land Mgmt, Dev & Planning\
nt Path: W:\Work\Eng, Land Mgmt, Dev & Planning\
ent Path: W:\Work\Eng, Land Mgmt, Dev & Planning\
ocument Path: W:\Work\Eng, Land Mgmt, Dev & Planning\
ent Path: W:\Work\Eng, Land Mgmt, Dev & Planning\

047-855 - O'Connell Drive



SCANNED COPY

abutted and abounded as follows, that is to say, commencing at a point in the northerly line of a reserved road, thirty (30) feet wide, being the south west angle of land leased by the Crown to John Battcock; thence running by said land North sixteen degrees East three hundred and seventy-two (372) feet; thence by land granted to Maurice Boland North three degrees West three hundred and thirty (330) feet; thence turning and running by Crown land South thirtythree degrees West five hundred and ninety (590) feet; thence by the aforesaid northerly line of the reserved road South forty-nine degrees East three hundred and fifteen (315) feet, more or less, to the point of commencement, all bearings being magnetic,

> Maurice Boland Vol. 65A Fol. 3

John Battcock A. Lease No. 2025

Scale : linch = 200 feet.

Land

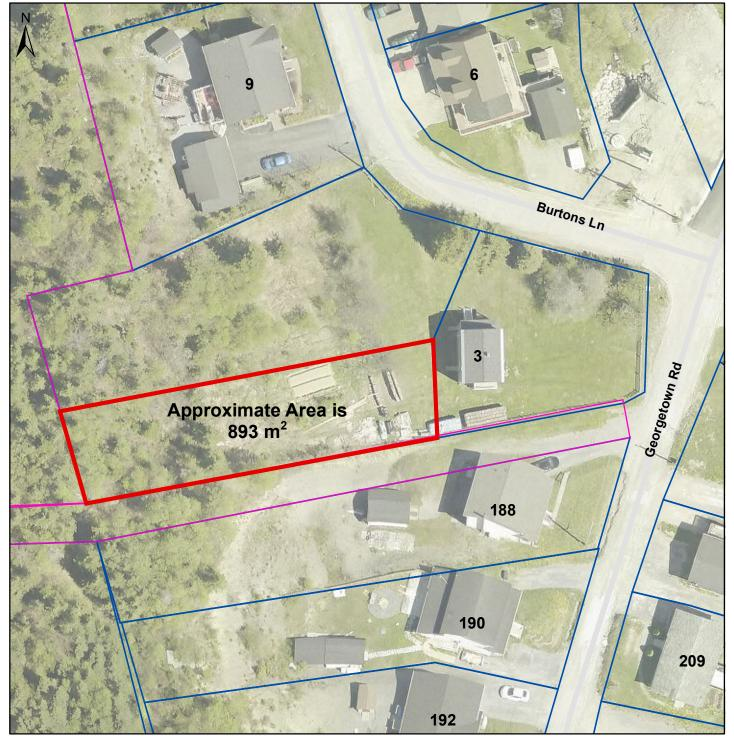
A. R. P. 2 . 2 . 14

ECCI Midd

crown

madnetic

10019830 PID



LEGEND	NOTES:	CORNER 2BROOK			
Location of Land for Sale	 Unless otherwise noted, all dimensions are in metres. This map is a working copy and is not to be used as an official document. It is available for 				
	references purposes only and not to be reproduced without written approval from the City of Corner Brook. 3. 7.5 cm orthoimagery acquired in 2019.	В	urtons Lane (PARID 2	14236)	
		DRAWN BY: Paul Benoist	DATE: 12/2/2019	<i>SCALE:</i> 1:600	FIGURE: 1
0 5 10	20 30 40 Meters	APPROVED BY: Brandon Duffy	COORD SYS: NAD 1983 MTM 3	<i>ZONE:</i> RMD/R	REVISION: 0

214-236 - Burtons Lane



BURTON'S LANE

SCHEDULE A

All that piece or parcel of land situated and being at Corner Brook, in the Electoral District of Bay of Islands, Province of Newfoundland and Labrador, being abutted and bounded as follows, that is to say:

Beginning at a point, said point being south eleven degrees forty-three minutes twenty-three seconds west, five hundred forty-eight decimal five eight four meters, and south twenty-two degrees fifty-eight minutes zero seconds west, eighteen decimal eight six three meters, from Province of Newfoundland and Labrador Control Survey Monument Number 77G-2882;

Thence running by land of Hedley Burden, south one degree forty-six minutes thirty-seven seconds east, fifteen decimal three four one meters;

Thence running by the northerly limit, six meters wide of a Right-of-Way, south seventy-nine degrees ten minutes twenty seconds west, fifty-six decimal five five one meters;

Thence running by land held by the City of Corner Brook, north fifteen degrees fifty-two minutes forty-two seconds west, fifteen decimal two four zero meters;

Thence running by land of Clyde Burden, north seventy-nine degrees twelve minutes five seconds east, sixty decimal three zero six meters, more or less, to the point of beginning;

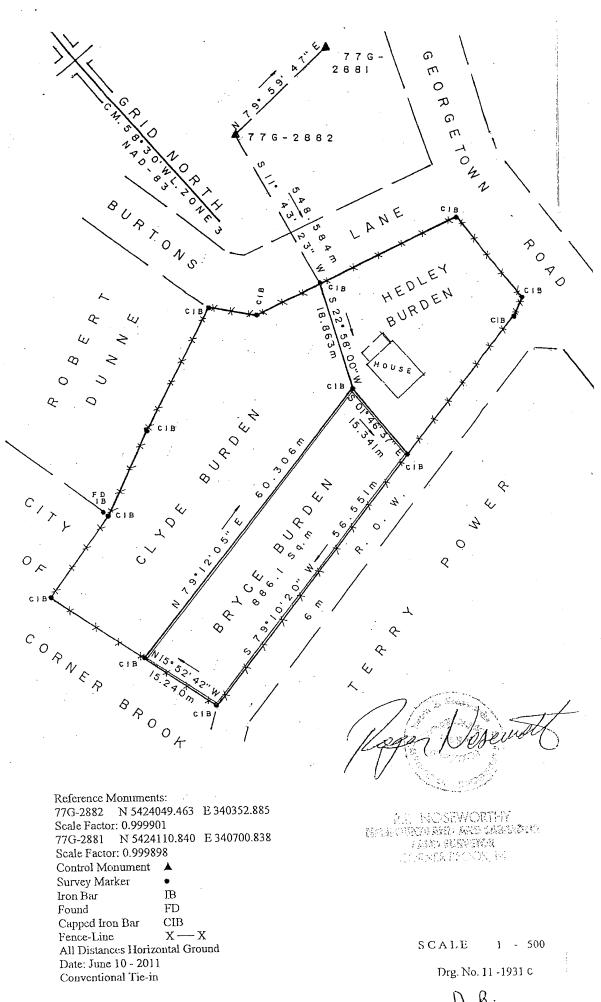
The above described parcel of land containing an area of 886.1 square meters, more or less;

All bearings being referred to the Meridian of fifty-eight degrees thirty minutes west longitude of the Three Degree Modified Transverse Mercator Projection, Zone 3, NAD-83 for the Province of Newfoundland and Labrador.

Drawing No.: 11-1931C Date: June 10, 2011

R.P. NOSEWORTHY WEIGHTMAN MOR LORANGE LAND SCHOOL COLLED DOOL NU

D.B



D.B.

Schedule A Burtons Ln Approximate Area is 1523 m² Georgetown Rd 3 188 10 190 (1)

LEGEND	NOTES:				
Location of Land for Sale	 Unless otherwise noted, all dimensions are in metres. This map is a working copy and is not to be used as an official document. It is available for 	CORNERBROOK			
	references purposes only and not to be reproduced without written approval from the City of Corner Brook. 3. 7.5 cm orthoimagery acquired in 2019.				
		<i>DRAWN BY:</i> Paul Benoist	DATE: 12/2/2019	<i>SCALE:</i> 1:600	FIGURE: 1
0 5 10	20 30 40 Meters	APPROVED BY: Brandon Duffy	COORD SYS: NAD 1983 MTM 3	<i>ZONE:</i> RMD/R	REVISION: 0

192

209

214-237 - Burtons Lane



BURTON'S LANE

SCHEDULE A

All that piece or parcel of land situated and being at Corner Brook, in the Electoral District of Bay of Islands, Province of Newfoundland and Labrador, being abutted and bounded as follows, that is to say:

Beginning at a point in the southerly limit of Burtons Lane, said point being south eleven degrees forty-three minutes twenty-three seconds west, five hundred forty-eight decimal five eight four meters from Province of Newfoundland and Labrador Control Survey Monument Number 77G-2882;

Thence running by land of Hedley Burden, south twenty-two degrees fifty-eight minutes zero seconds west, eighteen decimal eight six three meters;

Thence running by land of Bryce Burden, south seventy-nine degrees twelve minutes five seconds west, sixty decimal three zero six meters;

Thence running by land held by the City of Corner Brook, north fifteen degrees fifty-two minutes forty-two seconds west, nineteen decimal zero six nine meters,

And north seventy-six degrees forty-four minutes seven seconds east, sixteen decimal nine eight eight meters;

Thence running by land of Robert Dunne, north sixty-five degrees twenty-one minutes eighteen seconds east, seventeen decimal four one six meters,

And north sixty-eight degrees fourteen minutes thirty-four seconds east, twenty-three decimal five two seven meters;

Thence running by the southwesterly limit of the aforesaid Burtons Lane, south forty-one degrees forty-five minutes fifty-two seconds east, eight decimal one nine zero meters,

D.B.

And south seventy-four degrees eight minutes fifty-eight seconds east, twelve decimal six two six meters, more or less, to the point of beginning;

The above described parcel of land being subject to a portion of a pole-line easement, six meters wide, and a portion of two guy-wire easements, each three meters wide, extending onto the said land;

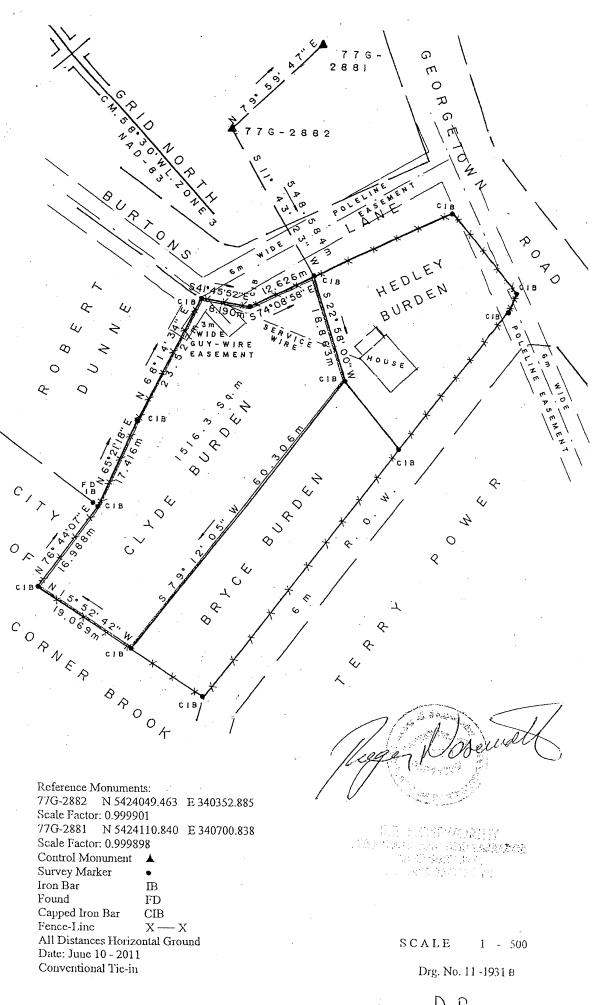
The above described parcel of land containing an area of 1,516.3 square meters, more or less;

All bearings being referred to the Meridian of fifty-eight degrees thirty minutes west longitude of the Three Degree Modified Transverse Mercator Projection, Zone 3, NAD-83 for the Province of Newfoundland and Labrador.

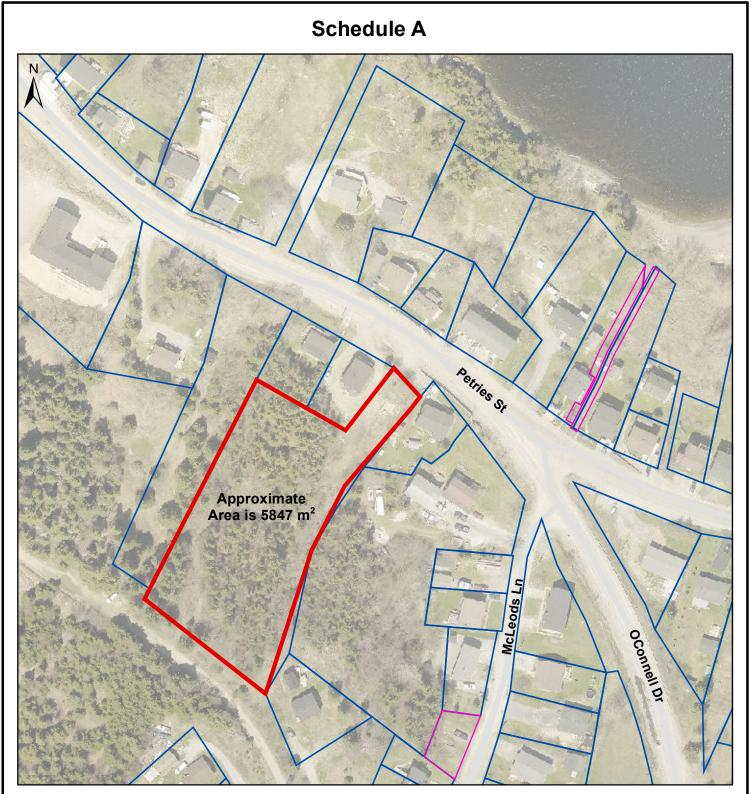
Drawing No.: 11-1931B Date: June 10, 2011

2.

C.P. MOSEV/ORTHV RAMARIN DOC MAR LARABOR MAR AND AND AND AND ADD AND AND AND ADD AND AND AND



D·B.



LEGEND	NOTES:				
Location of Land for Sale	 Unless otherwise noted, all dimensions are in metres. This map is a working copy and is not to be used as an official document. It is available for 	CORNERZBROOK			
	references purposes only and not to be reproduced without written approval from the City of Corner Brook. 3. 7.5 cm orthoimagery acquired in 2019.		Petries St (PARID 194	1926)	
		<i>DRAWN BY:</i> Paul Benoist	DATE: 12/2/2019	<i>SCALE:</i> 1:1,500	FIGURE: 1
0 15 30	60 90 120 Meters	APPROVED BY: Brandon Duffy	COORD SYS: NAD 1983 MTM 3	<i>ZONE:</i> RMD/R	REVISION: 0

<u> 194-926 - Petries Street</u>



194-926

DESCRIPTION OF LAND BEING CONVEYED FROM WILLIAM MAMER TO GLEN SAVARD.PETRIES ETREET.CORNER BROCK.NENFOUNDLAND AND LABRADOR.

15

ċ.

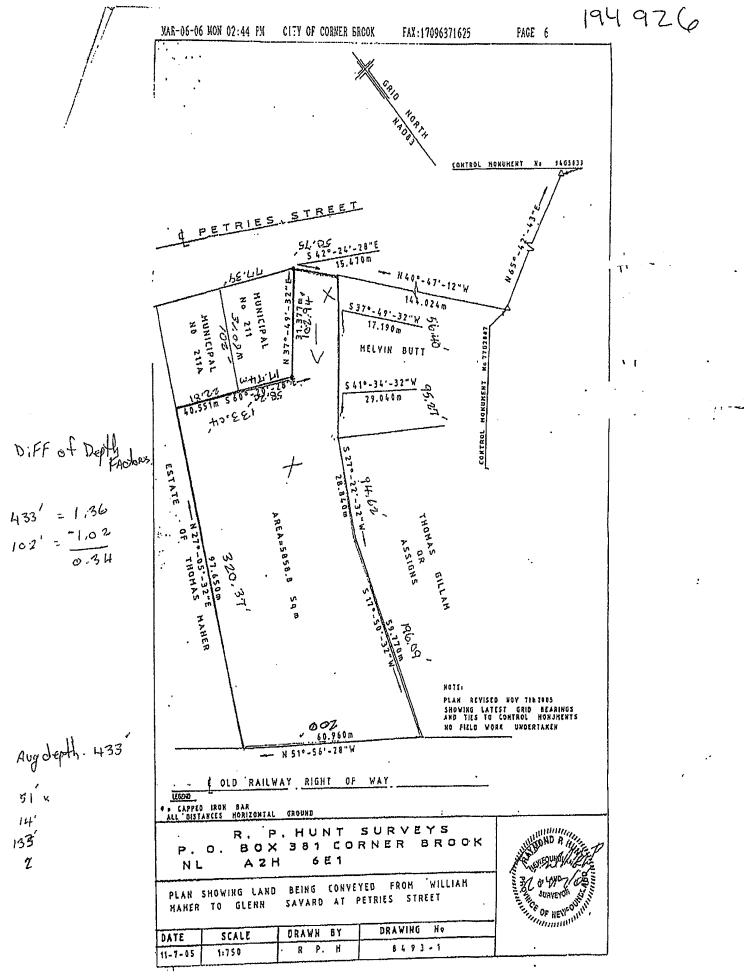
• 5.5

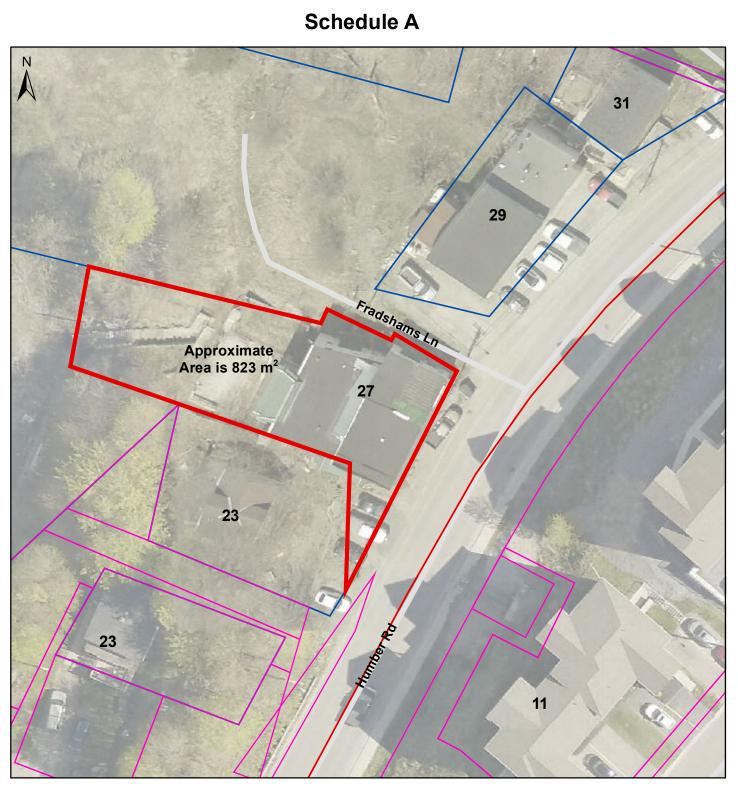
> All that piece or parcel of land situate and being at Petries .Street,City of Corner Brook,Electoral District of Bay of Islands, Province of Newfoundland and Labrador,abutted and bounded as follows,that is to say:

> Beginning at a point in the Southern limit of Petrics Street, said point being distant one hundred forty-four decimal zero two four (144.024) meters as measured on a bearing of North forty (40) degrees forty-moven (47) minutes twelve (12) seconds West from Control Survey Nonument No.77G2887.

Thence from the above described starting point by property of Nelvin Butt as follows:South thirty-seven (37) degrees forty-mine (49) minutes thirty-two (32) seconds West seventeen decimal one nine zoro (17,190) meters.South forty-one (41) degrees thirtyfour (34) minutes thirty-two (32)acconds Rest twenty-mine decimal sero four sero (29.040) meters, thence by land of Thomas Gillan or Assigns as follows: Bouth twenty-seven (27) degrees twenty-two (22) minutes thirty-two (32) seconds West twenty-eight decimal eight four zero (28.840) meters.South seventeen (17) degrees fifty (50) minutes thirty-two (32) seconds West fifty-nine decimal seven seven zero (59,770) meters, thence along the Northern limit of the old railway right-of-way North fifty-one (51) degrees fifty-six (56) minutes twenty-eight (28) seconds West sixty decimal nine six zero (60.960) meters, thence by land in the Estate of Thomas Maher North twenty-seven (27) degrees five (05) minutes thirtytwo (32) seconds East ninety-seven decipal six five zero (97.650) peters, thence by properties bearing Municipal No.211A and 211 Petries Street South sixty (60)degrees twenty (20)minutes twentyeight (28) seconds East forty decimal five five one (40.551) meters, thence continuing by property bearing Municipal No.211 Patries Street North thirty-seven (37) degrees forty-nine (49) minutes thirty-two (32) seconds East thirty-one decimal three seven seven (31.377) meters, thence along the Southern limit of Petries Street South forty-two (42) degrees twenty-four (24) minutos twenty-eight (28) seconds East fifteen decimal four seven zero meters to the point of beginning.

The horein described lot is shown and delineated in rod on a

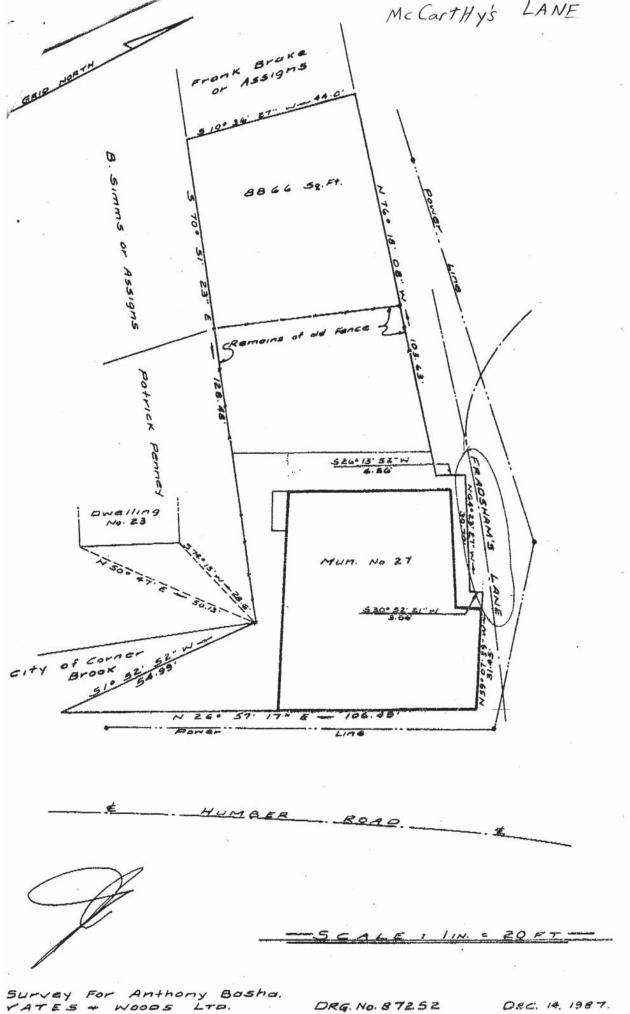




LEGEND	NOTES:				
Location of Land for Sale	 Unless otherwise noted, all dimensions are in metres. This map is a working copy and is not to be used as an official document. It is available for 	CORNERZBROOK			
	references purposes only and not to be reproduced without written approval from the City of Corner Brook. 3. 7.5 cm orthoimagery acquired in 2019.	27 Humber Road			
		<i>DRAWN BY:</i> Paul Benoist	DATE: 12/2/2019	<i>SCALE:</i> 1:500	FIGURE: 1
0 5 10	20 30 40 Meters	APPROVED BY: Brandon Duffy	COORD SYS: NAD 1983 MTM 3	ZONE: OS	REVISION: 0

046-663 - 27 Humber Road





Ŷ

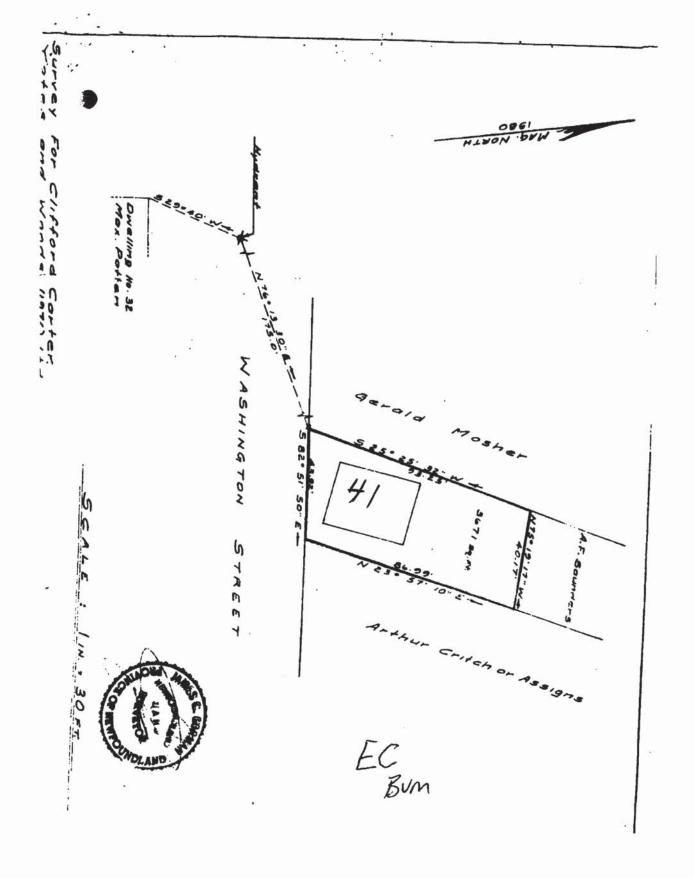
DRG. No. 872.52 086. 14. 1987.

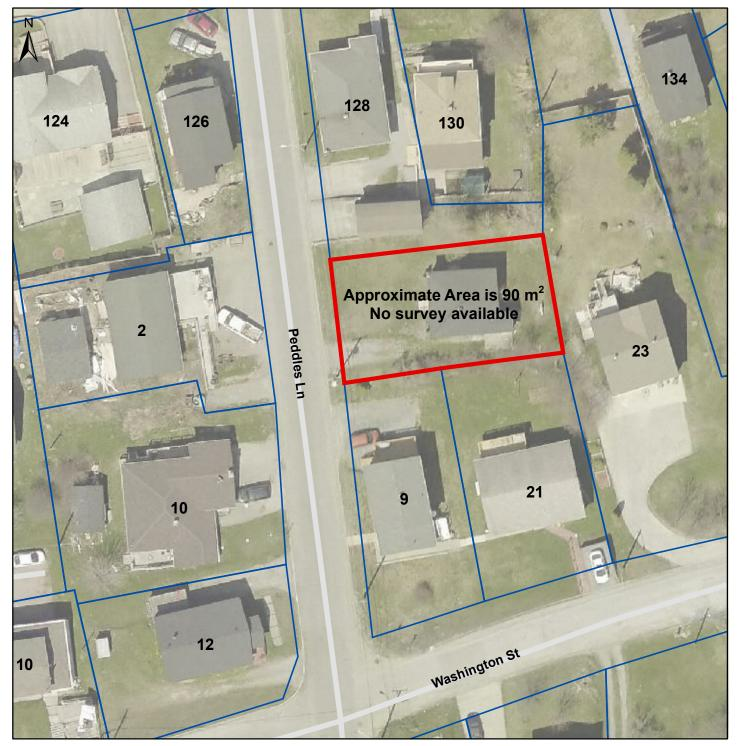


LEGEND	NOTES:				
Location of Land for Sale	 Unless otherwise noted, all dimensions are in metres. This map is a working copy and is not to be used as an official document. It is available for 	CORNEREBROOK			
	references purposes only and not to be reproduced without written approval from the City of Corner Brook. 3. 7.5 cm orthoimagery acquired in 2019.	41 Washington St			
		DRAWN BY: Paul Benoist	DATE: 12/2/2019	<i>SCALE:</i> 1:500	FIGURE: 1
0 5 10	20 30 40 Meters	APPROVED BY: Brandon Duffy	COORD SYS: NAD 1983 MTM 3	<i>ZONE:</i> RMD	REVISION: 0

050-244 - 41 Washington Street





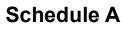


LEGEND	NOTES:				
Approximate Location of Land for Sale	 Unless otherwise noted, all dimensions are in metres. This map is a working copy and is not to be used as an official document. It is available for 	CORNER?BROOK			
	references purposes only and not to be reproduced without written approval from the City of Corner Brook. 3. 7.5 cm orthoimagery acquired in 2019.				
	 Size and shape of parcel is approximate as no survey is available. 	<i>DRAWN BY:</i> Paul Benoist	DATE: 12/2/2019	<i>SCALE:</i> 1:500	FIGURE: 1
0 5 10	20 30 40	APPROVED BY: Brandon Duffy	COORD SYS: NAD 1983 MTM 3	ZONE: RMD	REVISION: 0

048-148 - 5 Peddles Lane









LEGEND	NOTES:				
Location of Land for Sale	 Unless otherwise noted, all dimensions are in metres. This map is a working copy and is not to be used as an official document. It is available for 	CORNEREBROOK			
	references purposes only and not to be reproduced without written approval from the City of Corner Brook. 3. 7.5 cm orthoimagery acquired in 2019.	25 Tudor Street			
		DRAWN BY: Paul Benoist	DATE: 12/2/2019	SCALE: 1:500	FIGURE: 1
0 5 10	20 30 40 Meters	APPROVED BY: Brandon Duffy	COORD SYS: NAD 1983 MTM 3	<i>ZONE:</i> RMD	REVISION: 0

049-917 - 25 Tudor Street



. WITE 030 2170

[1]

۰. :

<u>к</u> х К

ر آري

in i Train Martin Marti

4

E

YATES & WOODS LIMITED NEWFOUNDLAND LAND SURVEYORS

LESUE BLOG. - FREMIER ORIVE CORNER BROOK, NEWFOUNDLAND A211 800

E

P. O. BOX 515

1

11

NEWFOUNDLAND

NND

SHEVE O

..cO

2

SCHEDULE "A" DESCRIPTION OF LOT 141 NE FOUNDLAND AND LABRALOR HOUSING CORPORATION PHASE 1B

All that piece or parcel of land lying South of Stillet G of the Newfoundland and Labrador Housing Corp. Sul-Division, Phase 18, in the city of Corner Brook and being further bounded and described as follows:

Starting at a point on the Southerly limit of Street C, said point being the Easterly corner of Lot 140;

RUNNING THENCE from the above described starting point along the Southerly limit of Street C along a circular curve of radius Three Hundred Eleven and Forty Eight Hundredths (311.46) feet to a point which bears South Forty Nine (49) Degrees Fifty Two (52) Minutes Nine, (09) Seconds East and is distant Forty Seven and Ninety Two Hundrodths (47.92) feet from the starting point;

THENCE by Lot 142, South Thirty Five (35) Degrees INITIALS For y Three (43) Minutes Eight (08) Seconds West One Hun irod Eleven (111.9) feet;

THENCE by land of Newfoundland and Labrador Housing Corporation North Forty Nine (47) Degrees Fifty Two (52) Minutes Nine (09) Seconds West Sixty Five (65 0) feat;

THENCE by Lot 140, North Forty Four (44) Degraes Thirty Two (32) Minutes Thirty Four (34) Saconda East One Hun Ired Eleven (111.0) feet to the starting point;

Containing in all Six Thousand Two Hundred Ninstean (6719) square feet more or Lons and being more particularly shown and delineated on the attached plan whe con it is outlined in rod.

Reserving Nevertheless from the above described piste or parcel of land an easoment as shown on the att iched plan.

> All bearings given are from the Grid North. MAS O.

/518 3

W 73135-90

Nov mbor 10, 1975 -

